

Geomorphological adjustements of the middle Garonne River downstram of Toulouse (South-West, France) since the 1950s under the effect of in-stream gravel mining

Hugo Jantzi, Jean-Michel Carozza, J.L. Probst, Philippe Valette

▶ To cite this version:

Hugo Jantzi, Jean-Michel Carozza, J.L. Probst, Philippe Valette. Geomorphological adjustements of the middle Garonne River downstram of Toulouse (South-West, France) since the 1950s under the effect of in-stream gravel mining. 3ème conférence internationale sur les recherches et actions au service des fleuves et grandes rivières, Jun 2018, Lyon, France. hal-01875582

HAL Id: hal-01875582 https://univ-tlse2.hal.science/hal-01875582

Submitted on 17 Sep 2018 $\,$

HAL is a multi-disciplinary open access archive for the deposit and dissemination of scientific research documents, whether they are published or not. The documents may come from teaching and research institutions in France or abroad, or from public or private research centers. L'archive ouverte pluridisciplinaire **HAL**, est destinée au dépôt et à la diffusion de documents scientifiques de niveau recherche, publiés ou non, émanant des établissements d'enseignement et de recherche français ou étrangers, des laboratoires publics ou privés. I.S.RIVERS LYON 2018

Geomorphological adjustments of the middle Garonne River downstream of Toulouse (South-West, France) since the 1950s under the effect of in-stream gravel mining

Ajustements géomorphologiques de la moyenne Garonne en aval de Toulouse (sud-ouest, France) depuis les années 1950 sous l'effet des extractions de granulats

Background

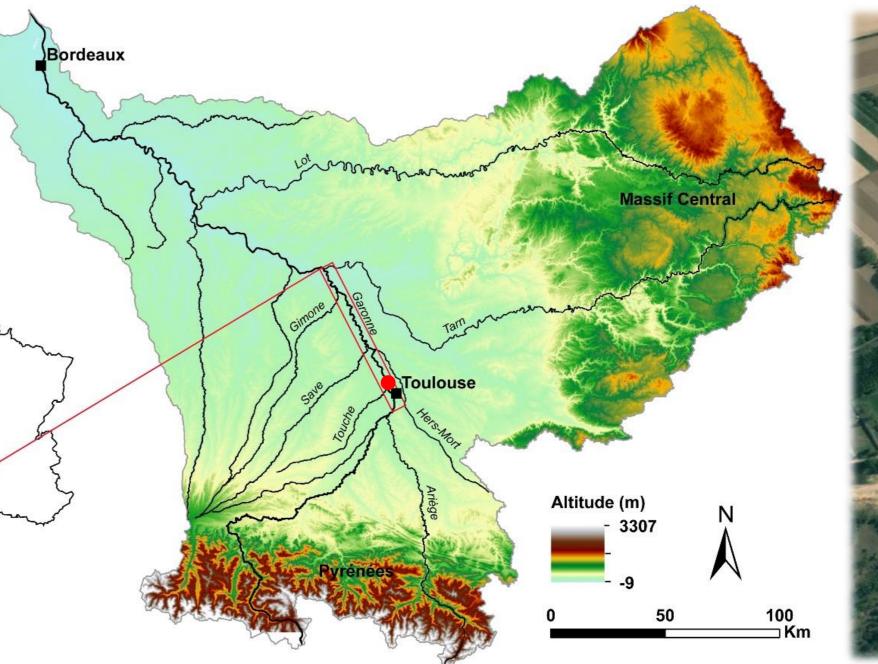
During the 20th century, significant geomorphological adjustments are observed on the Garonne river leading to channel narrowing (-60 m) and incision (-1,7 m).

□ It occurred especially from the 1950s as a consequence of intensive human interventions, such as dam construction, channel works and mainly by in-stream gravel mining with 20 M.m⁻³ extracted in 20 years.

□ Nowadays the river presents a significant sediment deficit resulting in bedrock outcrops over 51% of the total channel surface.

Study site

The study reach is located on the Garonne River, 10 km downstream of Toulouse





- at the town of Beauzelle.
- \Box Width: 130 m ; slope: 20% ; stream power: 400 W.m⁻².

Objectives

□ Identify the geomorphological changes occurring in the study reach under the effect of in-stream gravel mining during the 2nd half of the 20th century.

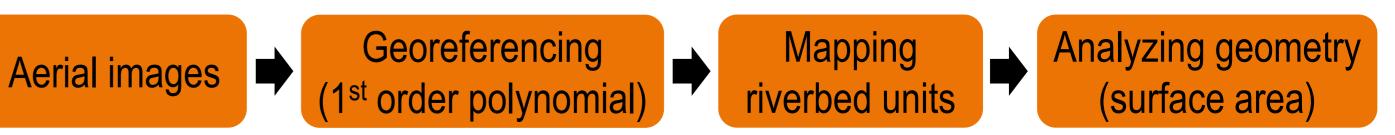
Quantify the riverbed degradation.

Highlight the transition processes between alluvial channel and bedrock channel.

Location map of the middle Garonne and the study reach (red dot) (IGN).

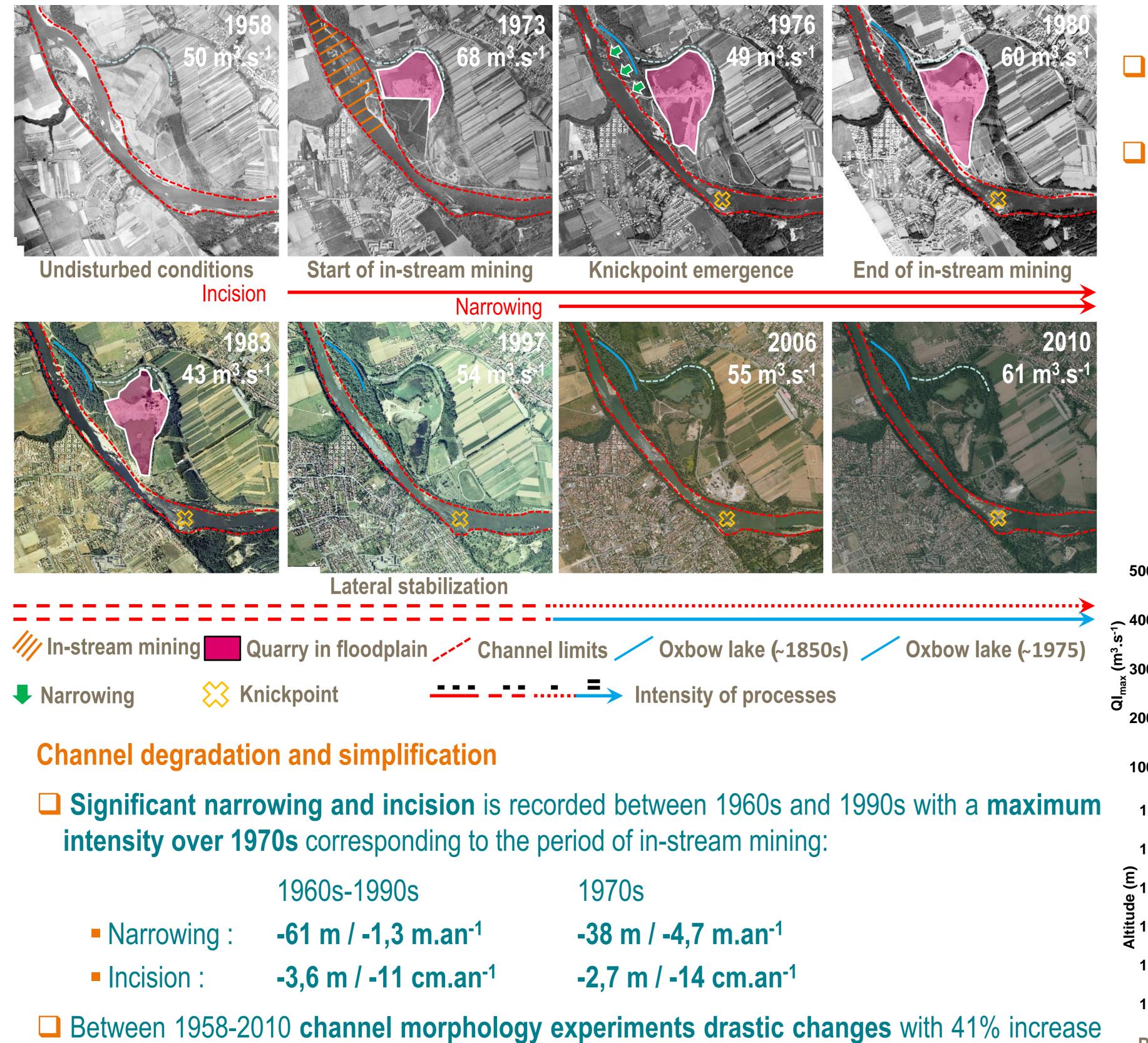
Methods

Spatial analysis from aerial images:



- Topographic data analysis from cross profiles.
- Hydrological data analysis based on flood records.

Changes in channel morphology



Process of incision

□ In-stream gravel mining with 389 000 m³ extracted over the 1970s according to archive sources.

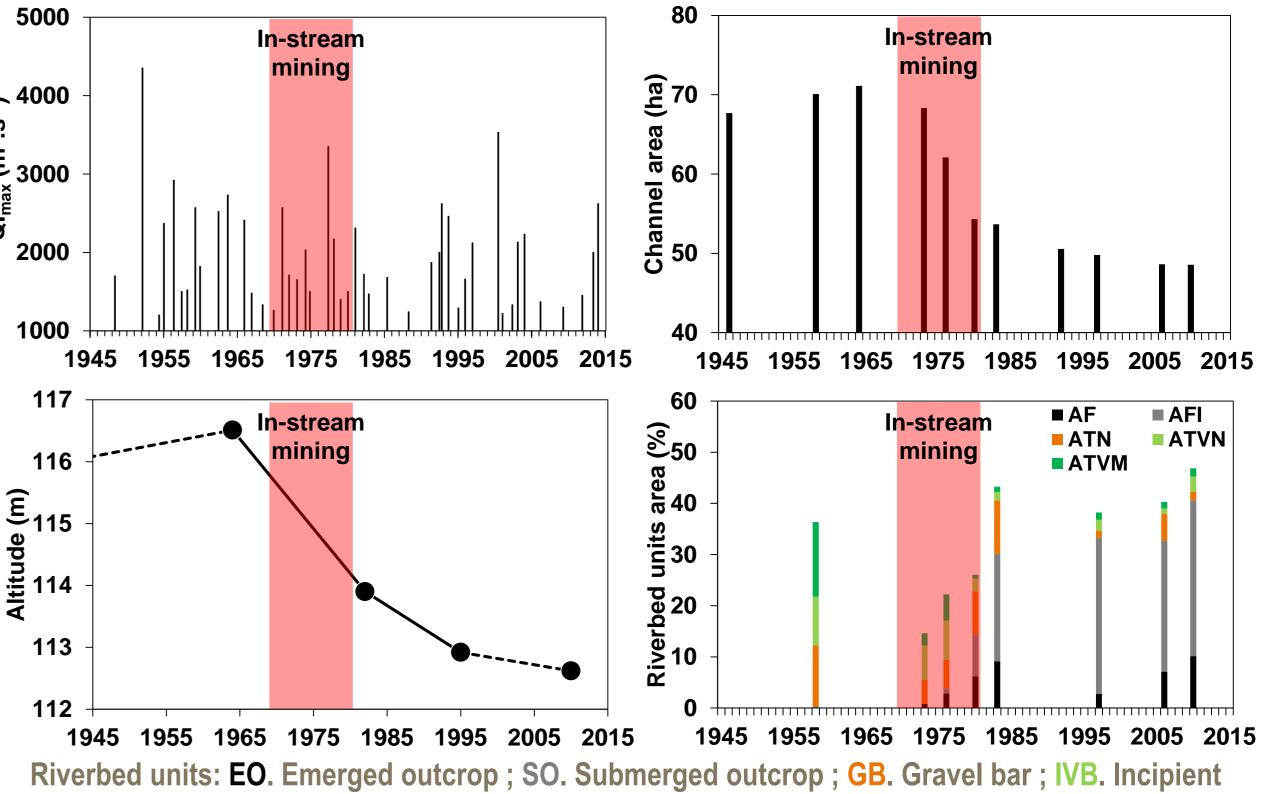
- □ In response, the channel experiments:
 - 1) bed channel load removal,
 - 2) erosional regression estimated at ~27 m.an⁻¹ leading to a gas line rupture (1982) 300 m upstream of the extraction site.



Aerial image of the study reach, Beauzelle (Haute-Garonne) (IGN).

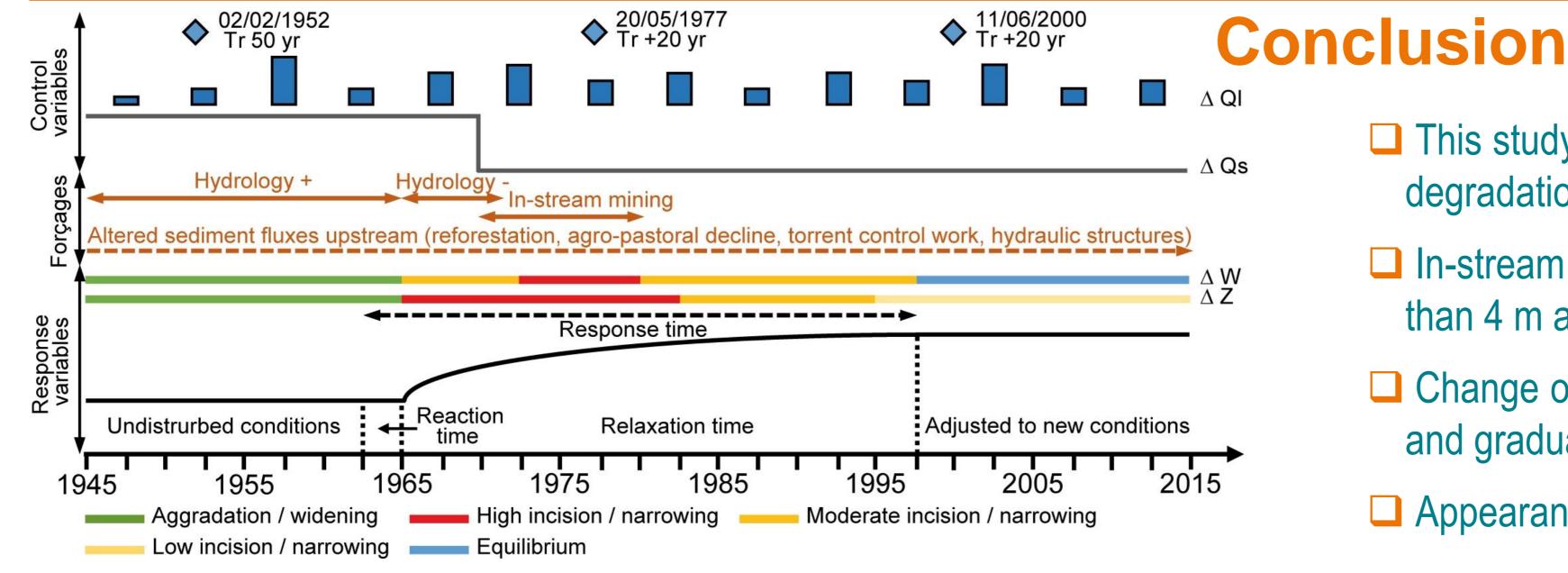


Knickpoint of Beauzelle at low flow ~45 m.s⁻¹ (Smeag).



vegetated bar; MVB. Mature vegetated bar.

in outcrops and 10%-15% decrease in gravel and vegetated bars.



QI. Discharge ; Qs. Solid discharge ; W. width ; Z. depth ; Tr. Return period

This study highlights the role of in-stream mining as the dominant factor in channel degradation at the local scale.

In-stream mining and lack of sediment connectivity resulted in an incision greater than 4 m and a high sediment deficit.

Change of incision process from evacuation of alluvial cover by regressive erosion and gradual outcropping of the bedrock to erosion of this latter.

Appearance of a knickpoint of more than 3 ha with 3 m difference in height.

Hugo Jantzi^{1*}, Jean-Michel Carozza², Jean-Luc Probst³, Philippe Valette¹ ¹ Université Jean Jaurès, GEODE UMR 5602 CNRS, Toulouse, France ² Université de La Rochelle, LIENSS UMR 7266 CNRS, La Rochelle, France ³ Université Paul Sabatier, ECOLAB UMR 5245 CNRS/INPT-ENSAT, Toulouse, France * Corresponding author : hugo.jantzi@univ-tlse2.fr / +33 (0)5 61 50 36 26





